

HISTORIC BRIDGE #16767 SLAYTONVILLE ROAD (CO. RD. 5) SEBASTIAN COUNTY

**CONCRETE CONTINUOUS SLAB** 

**CROSSES - HARTFORD CREEK** 

**DATE OF CONSTRUCTION – 1943** 

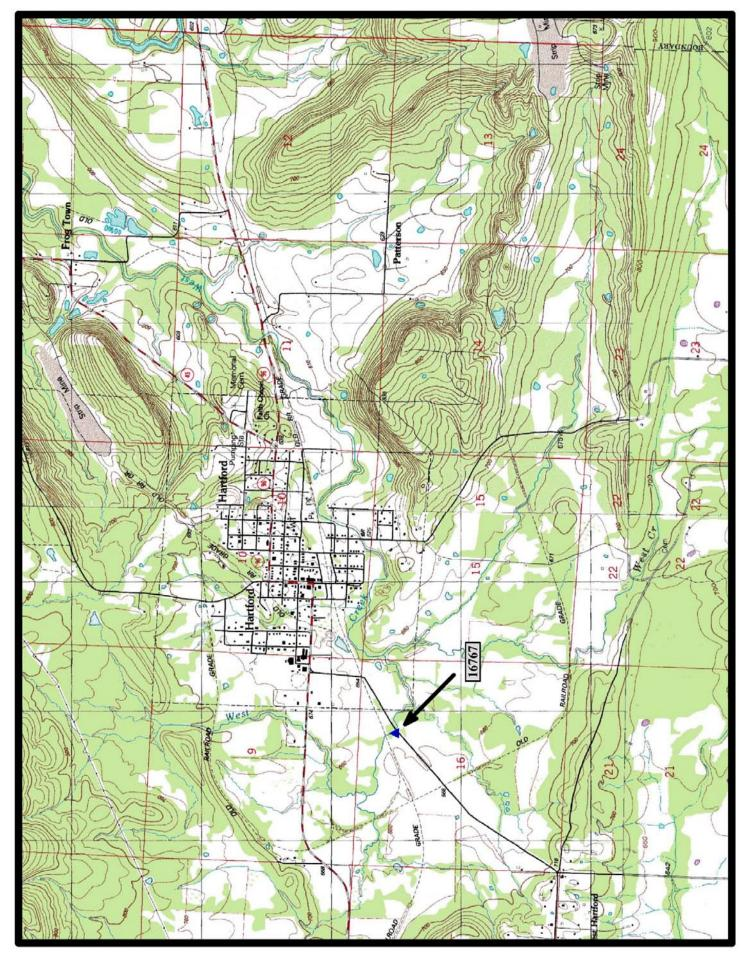
**BUILDER - WORK PROGRESS ADMINISTRATION (WPA)** 

**HISTORIC BRIDGE INVENTORY DATE - 2010** 

SHPO NUMBER -

HAER NUMBER -

DATE LISTED ON NATIONAL REGISTER - LAT./LONG. 35:00:57.59, -94:23:37.51





HISTORIC BRIDGE #16777
GAP ROAD (Co. Rd. 23)
SEBASTIAN COUNTY

**CONCRETE CONTINUOUS SLAB** 

**CROSSES - SUGAR LOAF CREEK** 

**DATE OF CONSTRUCTION – 1941** 

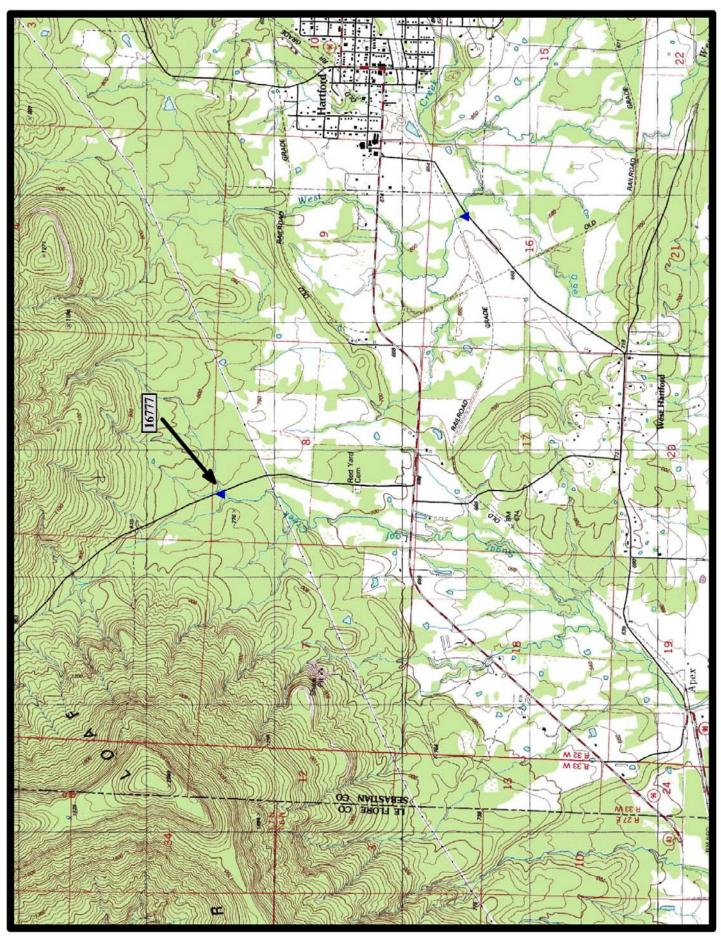
**BUILDER - WORK PROGRESS ADMINISTRATION (WPA)** 

**HISTORIC BRIDGE INVENTORY DATE - 2010** 

SHPO NUMBER -

HAER NUMBER -

DATE LISTED ON NATIONAL REGISTER - LAT./LONG. 35:01:58.59, -94:25:04.54





HISTORIC BRIDGE #16808 COUNTY ROAD 63 SEBASTIAN COUNTY

**CONCRETE CONTINUOUS SLAB** 

**CROSSES - UNNAMED CREEK** 

**DATE OF CONSTRUCTION – 1939** 

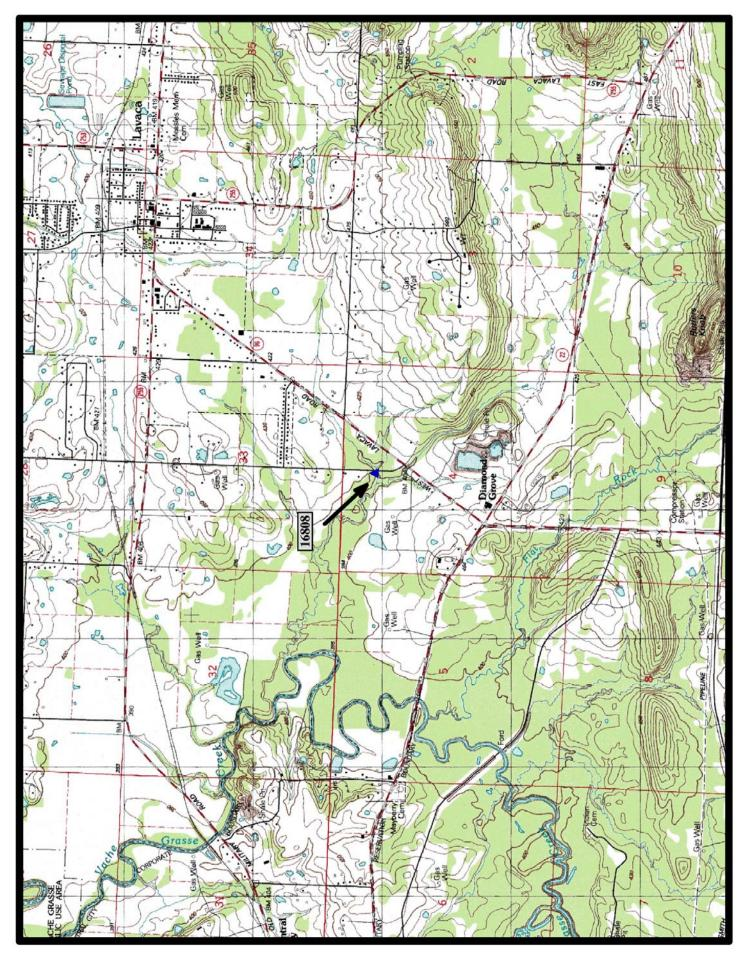
**BUILDER - WORK PROGRESS ADMINISTRATION (WPA)** 

**HISTORIC BRIDGE INVENTORY DATE - 1995** 

SHPO NUMBER -

HAER NUMBER -

DATE LISTED ON NATIONAL REGISTER - 5/5/1995 LAT./LONG. 35:19:14.25, -94:11:45.47



North



HISTORIC BRIDGE #16811
MILL CREEK MOUNTAIN ROAD (Co. Rd. 67)
SEBASTIAN COUNTY

**CONCRETE CONTINUOUS SLAB** 

**CROSSES - UNNAMED CREEK** 

**DATE OF CONSTRUCTION – 1940** 

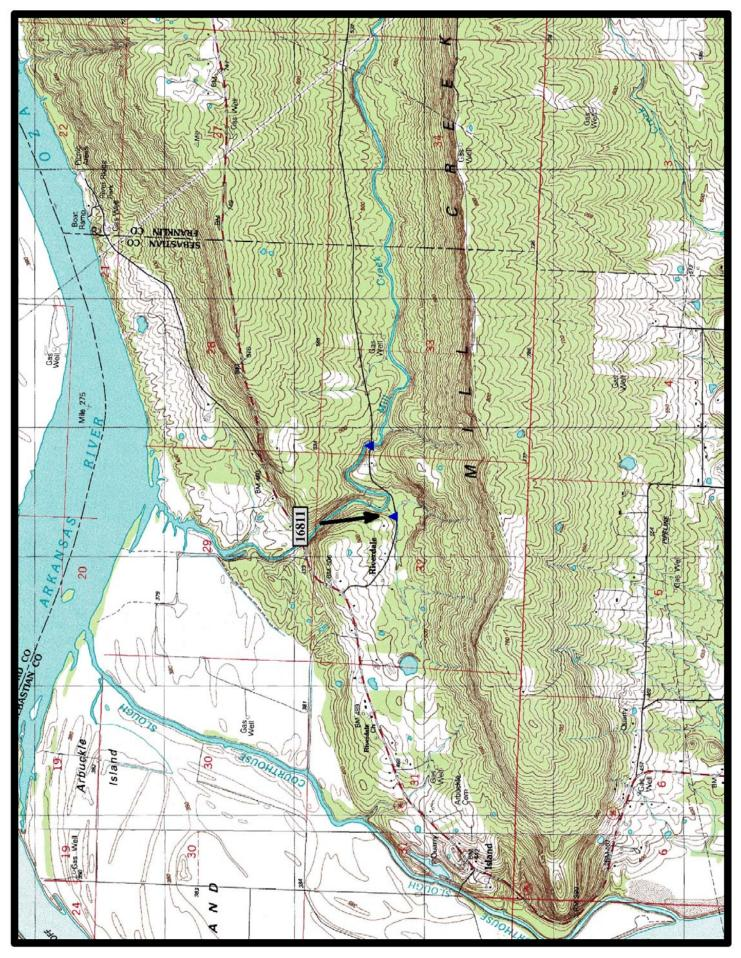
**BUILDER - WORK PROGRESS ADMINISTRATION (WPA)** 

HISTORIC BRIDGE INVENTORY DATE - 2010

SHPO NUMBER -

HAER NUMBER -

DATE LISTED ON NATIONAL REGISTER - LAT./LONG. 35:25:20.43, -94:05:52.83





HISTORIC BRIDGE #16812
MILL CREEK MOUNTAIN ROAD (CO. RD. 67)
SEBASTIAN COUNTY

**CONCRETE CONTINUOUS SLAB** 

CROSSES - MILL CREEK

**DATE OF CONSTRUCTION – 1940** 

**BUILDER - WORK PROGRESS ADMINISTRATION (WPA)** 

**HISTORIC BRIDGE INVENTORY DATE - 2010** 

SHPO NUMBER -

HAER NUMBER -

DATE LISTED ON NATIONAL REGISTER - LAT./LONG. 35:25:26.57, -94:05:31.31

